

Street & Stormwater Drainage Fee Ordinance Update



First Reading of Ordinance 2024-11: Amending 8.04 Stormwater Drainage Fee

ORDINANCE 2024 - 11

AN ORDINANCE AMENDING THE MUNICIPAL ORDINANCES OF THE CITY OF HARRISBURG BY AMENDING CHATER 8.04 STORMWATER DRAINAGE

BE IT ORDAINED by the City Council of the City of Harrisburg as follows:

ARTICLE I – PURPOSE AND JURISDICTION

SECTION 1 - PURPOSE.

Ordinance 2024 - 11 is an ordinance to amend the Municipal Ordinances of the City of Harrisburg. The Harrisburg City Council has deemed these regulations and controls to be reasonable and related to the purpose of promoting the health, safety, and general welfare of the City of Harrisburg.

SECTION 2 – JURISDICTION.

This Ordinance shall govern all territory within the statutory jurisdiction of the City of Harrisburg, South Dakota.

SECTION 3 - SEVERABILITY AND SEPARABILITY.

Should any Article, Section, Subsection, or Provision of this Ordinance be found to be or declared invalid or unconstitutional by a court of competent jurisdiction, such decision shall not affect the validity or constitutionality of the Ordinance as a whole or any part thereof, other than the portion so declared to be invalid or unconstitutional.

ARTICLE II – AMENDMENTS TO CHAPTER 8.04 STORMWATER DRAINAGE

Chapter 8.04 of the Municipal Ordinances of the City Harrisburg shall be replaced in its entirety with the following:

CHAPTER 8.04 STORMWATER DRAINAGE

- 8.0401 <u>Purpose:</u> The purpose is to establish a charge against real property within the city for the operation, maintenance, and capital expenses of the stormwater drainage system pursuant to the powers granted to the municipality by the State of South Dakota under SDCL 9-43-138.
- 8.0402 <u>Fee.</u> All real property within the city shall be charged an annual fee for the operation, maintenance, and capital improvements of the stormwater drainage system. The fee for

such property shall be based on the parcel area, a runoff weighting factor, and a unit financial charge. The fee is determined as follows:

- A. The Storm Drainage Fee equals the runoff weighting factor, multiplied by the parcel area (square feet), multiplied by the unit financial charge (dollars per square feet).
- 8.0403 <u>Runoff weighting factor</u>. The runoff weighting factor is determined by the zoning and indicates the relative volume of storm water runoff from a land parcel, as a function of the percentage of impervious surfaces covering each land parcel. The runoff weighting factor is assigned by zoning classification except for schools, as shown in Table I:

Table I: Runoff Weighting Factor

	Runoff
Zoning	Weighting
	Factor
NR - Natural Resource	1
A-1 - Agricultural	0
A-2 – Rural Residential	0
R-1 - Single Family Detached Residential	7.5
R-2 – Low Density Residential	11.25
R-3 – Multi-Family Residential	11.25
R-4 - High Density Residential	11.25
CB – Central Business	17
GB – General Business	17
LI – Light Industrial	18.75
HI – Heavy Industrial	18.75
School	7.5
Exempt Properties	0

- 8.0404 <u>Parcel area.</u> The parcel area is provided by the Lincoln County Assessor's Office and the Lincoln County Register of Deeds.
- 8.0405 <u>Unit Financial Charge</u>. The unit financial charge shall be set annually by resolution of the City Council with an anticipated, minimum annual increase of 3% thereafter.

8.0406 Study.

A. Upon written request from a property owner, a detailed site study will be conducted by the city engineer to determine the runoff weighting factor. This written request must be submitted to the Authorized Official on or before April 30 of the year the fees are charged to the subject land parcel. The city engineer shall calculate the percentage of impervious area for the subject parcel which contributes storm water runoff to the stormwater drainage system of the city. This system includes the storm drainage pipe, drainageways, the diversion channel, and Nine Mile Creek within the city. The runoff weighting factor is then determined through utilization of Table II.

This calculation shall be completed by July 1 of the year the written appeal is requested.

Table II

$\begin{array}{c ccccccccccccccccccccccccccccccccccc$			
0 0.04 1.0 10 0.19 4.75 15 0.26 6.5 20 0.30 7.5 30 0.38 9.5 40 0.45 11.25 50 0.53 13.25 60 0.60 15.0 70 0.68 17.0 80 0.75 18.75 90 0.83 20.75	Percentage	Average Runoff to	Runoff Weighting
10 0.19 4.75 15 0.26 6.5 20 0.30 7.5 30 0.38 9.5 40 0.45 11.25 50 0.53 13.25 60 0.60 15.0 70 0.68 17.0 80 0.75 18.75 90 0.83 20.75	Impervious Area	Rainfall Ratio (Rv*)	Factor (Rv × 25)
15 0.26 6.5 20 0.30 7.5 30 0.38 9.5 40 0.45 11.25 50 0.53 13.25 60 0.60 15.0 70 0.68 17.0 80 0.75 18.75 90 0.83 20.75	0	0.04	1.0
20 0.30 7.5 30 0.38 9.5 40 0.45 11.25 50 0.53 13.25 60 0.60 15.0 70 0.68 17.0 80 0.75 18.75 90 0.83 20.75	10	0.19	4.75
30 0.38 9.5 40 0.45 11.25 50 0.53 13.25 60 0.60 15.0 70 0.68 17.0 80 0.75 18.75 90 0.83 20.75	15	0.26	6.5
40 0.45 11.25 50 0.53 13.25 60 0.60 15.0 70 0.68 17.0 80 0.75 18.75 90 0.83 20.75	20	0.30	7.5
50 0.53 13.25 60 0.60 15.0 70 0.68 17.0 80 0.75 18.75 90 0.83 20.75	30	0.38	9.5
60 0.60 15.0 70 0.68 17.0 80 0.75 18.75 90 0.83 20.75	40	0.45	11.25
70 0.68 17.0 80 0.75 18.75 90 0.83 20.75	50	0.53	13.25
80 0.75 18.75 90 0.83 20.75	60	0.60	15.0
90 0.83 20.75	70	0.68	17.0
	80	0.75	18.75
100 0.90 22.5	90	0.83	20.75
100 0.50 22.3	100	0.90	22.5

- B. Interpolation of the runoff weighting factor for a given percentage of impervious area not listed in Table II may be obtained by assuming a linear relationship between the values listed.
- C. The Authorized Official may direct that the runoff weighting factor for a given parcel be calculated by a detailed site investigation and Table II, where an obvious departure from the percentage of impervious surfaces of similar land uses exists. The weighting factor may be adjusted to a lower value based on the current state of development of the parcel.
- D. A determination of the runoff weighting factor, resulting from a detailed site investigation and Table II, brought about either by written request from a property owner or direction from the Authorized Official, shall be used in the calculation of the subject parcels stormwater drainage fee and shall replace the factor previously derived from Table I, even if the resulting value is higher.
- 8.0407 <u>Exemptions.</u> Properties exempt from this chapter include undeveloped land and land used as a cemetery. Undeveloped land is exempt until the property is developed and occupied.
- 8.0408 <u>Collection</u>. The stormwater drainage fee established in chapter 8.0401 shall be an annual charge. The first half of the fee is due on May 1, and the second half is due on November 1, of the same year, payable at the Lincoln County Treasurer's office. These fees shall be remitted or turned over to the city finance director, at least once a month, by the county treasurer.

Page 1 of 4



First Reading of Ordinance 2024-12: Adding 6.09 Street Maintenance Fee

ORDINANCE 2024 - 12

AN ORDINANCE AMENDING THE MUNICIPAL ORDINANCES OF THE CITY OF HARRISBURG BY ADDING CHAPTER 6.09 STREET MAINTENANCE FEE

BE IT ORDAINED by the City Council of the City of Harrisburg as follows:

ARTICLE I - PURPOSE AND JURISDICTION

SECTION 1 - PURPOSE.

Ordinance 2024 - 12 is an ordinance to amend the Municipal Ordinances of the City of Harrisburg. The Harrisburg City Council has deemed these regulations and controls to be reasonable and related to the purpose of promoting the health, safety, and general welfare of the City of Harrisburg.

SECTION 2 - JURISDICTION.

This Ordinance shall govern all territory within the statutory jurisdiction of the City of Harrisburg, South Dakota.

SECTION 3 - SEVERABILITY AND SEPARABILITY.

Should any Article, Section, Subsection, or Provision of this Ordinance be found to be or declared invalid or unconstitutional by a court of competent jurisdiction, such decision shall not affect the validity or constitutionality of the Ordinance as a whole or any part thereof, other than the portion so declared to be invalid or unconstitutional.

ARTICLE II – AMENDMENT TO TITLE 6 – STREETS, SIDEWALKS, AND PUBLIC PLACES

The following Chapter 6.09 shall be added to the Municipal Ordinances of the City of Harrisburg:

CHAPTER 6.09 STREET MAINTENANCE FEE

- 6.0901 <u>Purpose</u>. The purpose is to establish a charge against real property within the city for the operation and maintenance of the streets pursuant to the powers granted to the municipality by the State of South Dakota under SDCL 9-43-138.
- 6.0902 Fee. All real property fronting and abutting streets that are maintained by and within the city shall be charged an annual fee for the operation and maintenance of the streets. The fee for such property shall be based on the lot area, a land use weighting factor, and a unit financial charge. The fee is determined as follows:

- A. The Street Maintenance Fee equals the land use weighting factor, multiplied by the parcel area (square feet), multiplied by the unit financial charge (dollars per square feet).
- 6.0903 <u>Land Use Weighting Factor</u>. The land use weighting factor is determined by the zoning and indicates the relative traffic volume from a land parcel, as a function of the average weekday trip generation as determined by the 11th edition of the Institute of Traffic Engineer's (ITE) Trip Generation Handbook and the unit density per acre of each land parcel. The land use weighting factor is to be assigned by zoning type except for operating mini-warehouses (storage units), schools, churches, or exempt properties as shown in Table I:

Table I: Land Use Weighting Factors

	Land Use
Zoning	Weighting
	Factor
NR - Natural Resource	0
A-1 - Agricultural	0
A-2 – Rural Residential	0
R-1 - Single Family Detached Residential	25.65
R-2 – Low Density Residential	39.61
R-3 – Multi-Family Residential	53.92
R-4 – High Density Residential	80.88
CB – Central Business	63.44
GB – General Business	63.44
LI – Light Industrial	36.04
HI – Heavy Industrial	36.04
Mini-Warehouses (Storage Units)	28.3
School	8.00
Churches	8.00
Exempted Properties	0

- 6.0904 <u>Parcel area.</u> The parcel area is provided by the Lincoln County Assessor's Office and the Lincoln County Register of Deeds.
- 6.0905 <u>Unit Financial Charge</u>. The unit financial charge shall be set annually by resolution of the City Council with an anticipated, minimum annual increase of 3% thereafter.
- 6.0906 Study. Upon written request from a property owner, a detailed site study will be conducted by the city engineer to determine the land use weighting factor. This written request must be submitted to the Authorized Official on or before April 30 of the year the fees are charged to the subject land parcel. The city engineer shall calculate the land use weighting factor using the appropriate ITE code and associated average rate in the latest edition of the ITE's Trip Generation Handbook. The Authorized Official may direct that the land use weighting factor for a given parcel be calculated by a detailed site

investigation, where an obvious departure from the trip generation of similar land uses exists. The weighting factor may be adjusted to a lower value based on the current state of the development of the parcel. A determination of the land use weighting factor, resulting from a detailed site investigation, brought about either by written request from a property owner or direction from the Authorized Official, shall be used in the calculation of the subject parcels street maintenance fee and shall replace the factor previously derived from Table I, even if the resulting value is higher.

- 6.0907 <u>Exemptions.</u> Properties exempt from this chapter include undeveloped land and land used as a cemetery. Undeveloped land is exempt until the property is developed and occupied.
- 6.0908 <u>Collection</u>. The street maintenance fee established in chapter 6.0901 shall be an annual charge. The first half of the fee is due on May 1, and the second half is due on November 1, of the same year, payable at the Lincoln County Treasurer's office. These fees shall be remitted or turned over to the city finance director, at least once a month, by the county treasurer.
- 6.0909 <u>Fund established.</u> The special street maintenance fees paid to the city shall be kept in a separate fund to be known as the street maintenance fund. This fund shall be used to pay the cost of financing the operation and maintenance of the streets.

Dated this day of	, 2024.	
	Mayor	
ATTEST:		
Finance Officer		
1st Reading:		
2 nd Reading:		
Publication:		

Effective Date:

Page 2 of 3

Page 2 of 3



Ordinance 2024-12: Adding 6.09 Street Maintenance Fee

- No rate increases in 2025.
- Churches and Storage Units will see a reduction.

Churches

Separated from R2 category.

Residential 2 - 39.61 → Churches - 8.00

• 80% decrease

Storage Units

Separated from the Industrial category to Mini-Warehouses (Storage Units).

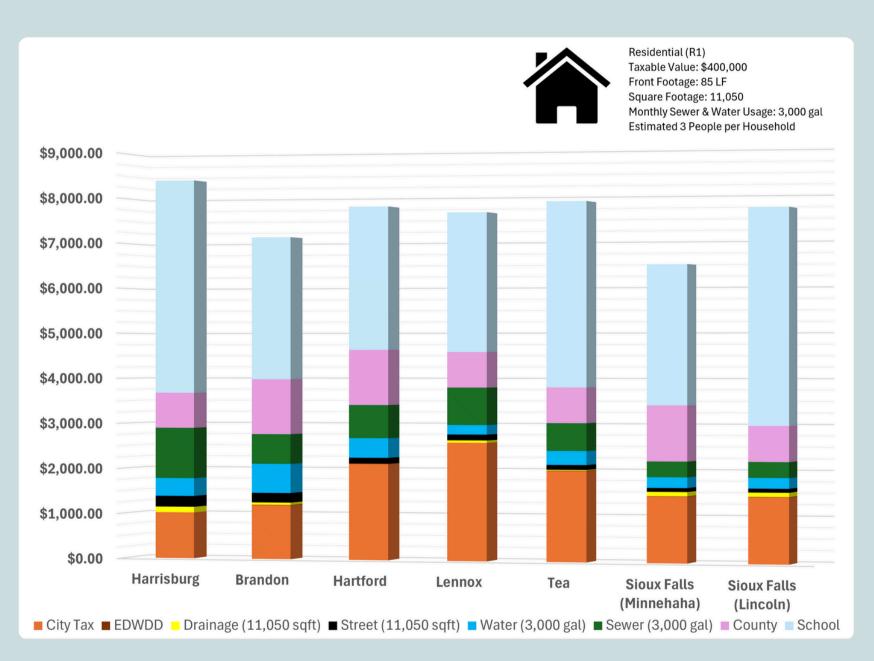
Industrial - 36.04 → Mini-Warehouses (SU) - 28.3

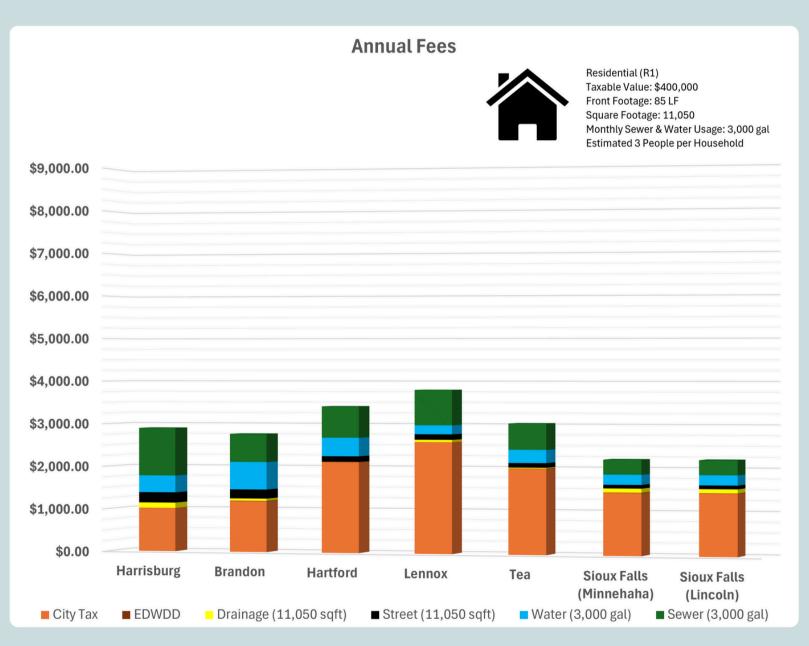
• 21% decrease

Table I: Land Use Weighting Factors		
Zoning	Land Use Weighting	
	Factor	
NR - Natural Resource	0	
A-1 - Agricultural	0	
A-2 - Rural Residential	0	
R-1 - Single Family Detached Residential	25.65	
R-2 – Low Density Residential	39.61	
R-3 – Multi-Family Residential	53.92	
R-4 – High Density Residential	80.88	
CB – Central Business	63.44	
GB – General Business	63.44	
LI – Light Industrial	36.04	
HI – Heavy Industrial	36.04	
Mini-Warehouses (Storage Units)	28.3	
School	8.00	
Churches	8.00	
Exempted Properties	0	



City Cost Comparison



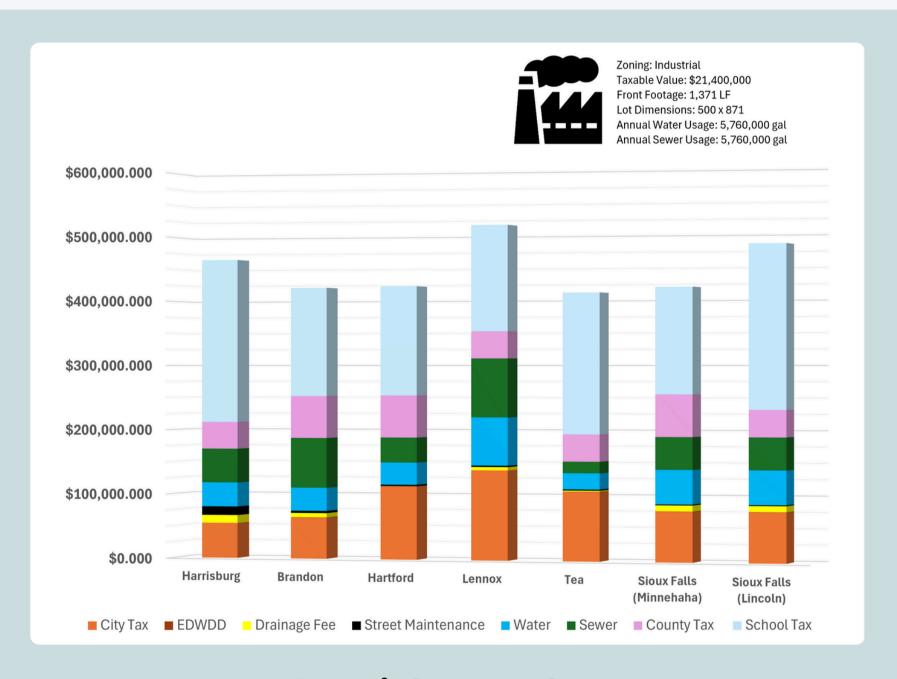


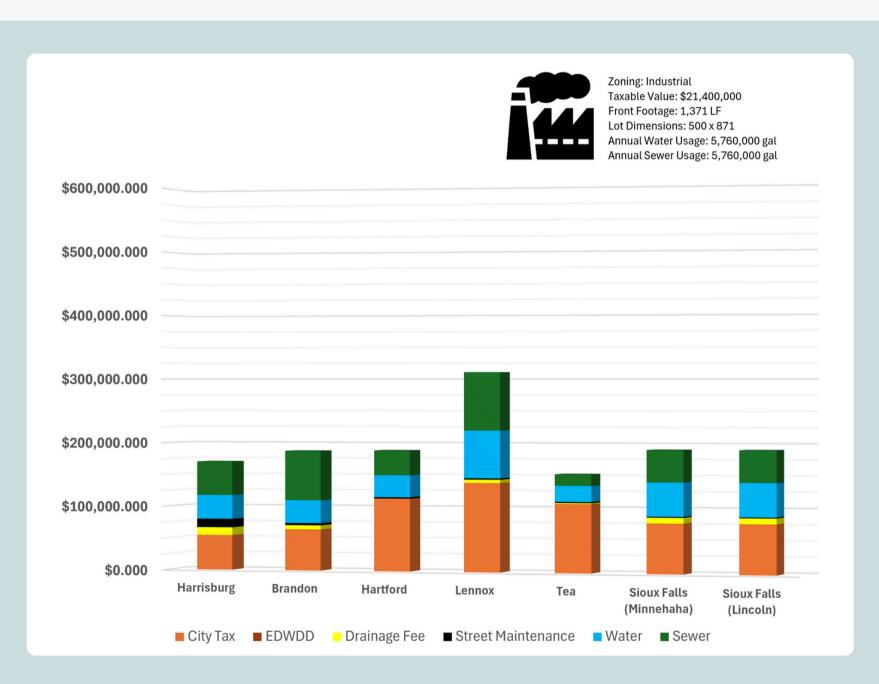
Residential Annual Fees

Residential Annual Fees
No School or County



City Cost Comparison





Industrial Annual Fees

Industrial Annual Fees
No School or County