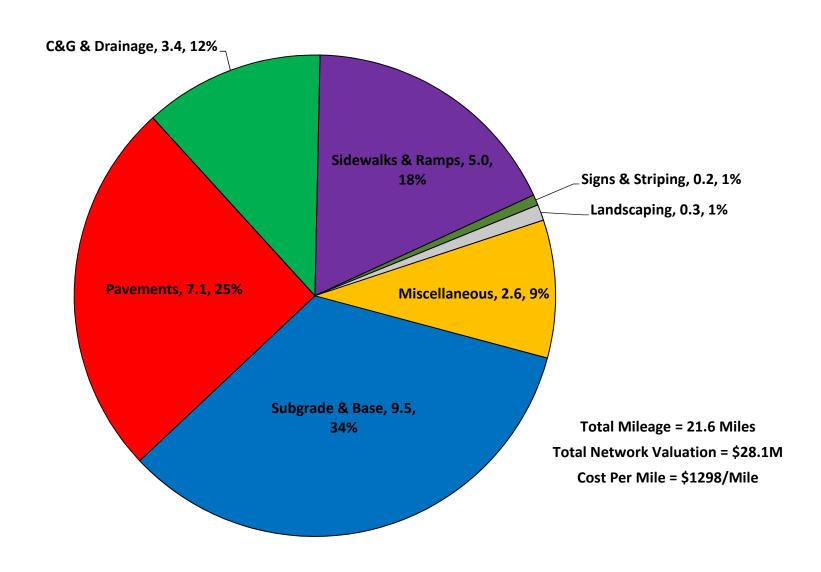
Pavement Condition Analysis Results

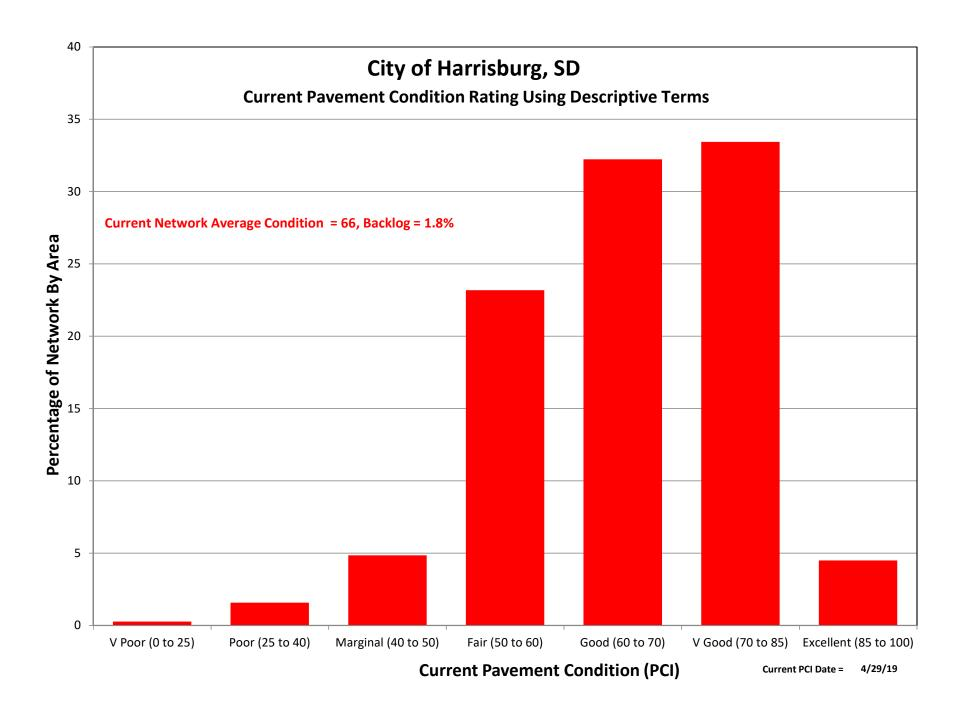
City of Harrisburg, SD

Performed by IMS Infrastructure Management Services

2019

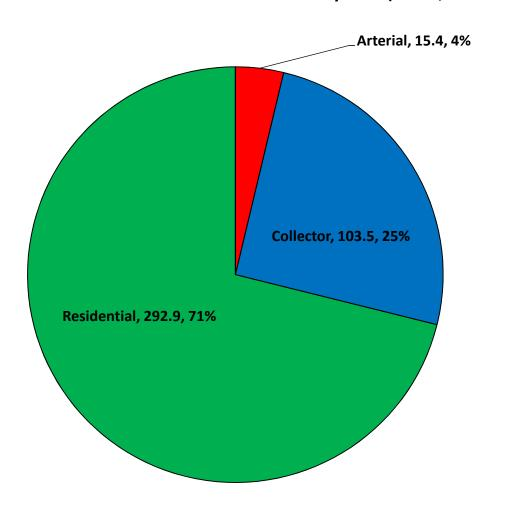
City of Harrisburg, SD Network Valuation (Asset, \$M, %)





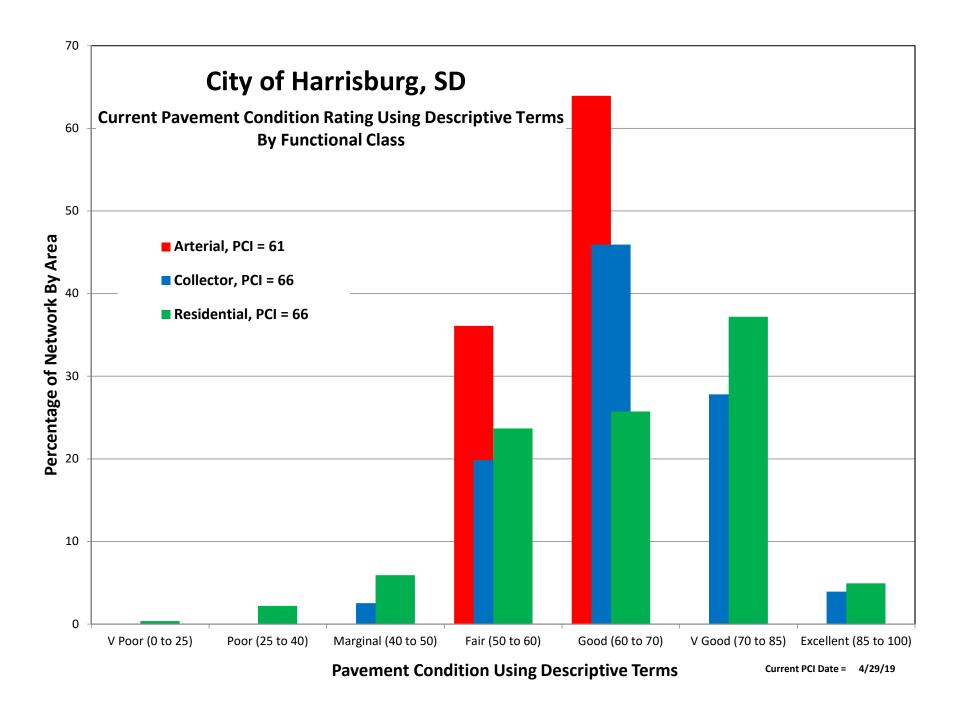
City of Harrisburg, SD

Functional Classification Distribution By Area (FunCL, 000's Sq Yds, %)



Total Mileage = 21.6 Miles

Total Area = 412k Sq Yards



City of Harrisburg, SD

Pavement Type Distribution By Area (Pavetype, 000's Sq Yds, %)

